

TAKE NOTICE that, at 10am UK time on Friday 17 May 2024, the British Indian Ocean Territory Court of Appeal will hear, in open court, an application for special leave/permission to appeal, with appeal to follow if granted, in the matter of The Commissioner v The King (on the application of VT & Ors) [2024] BIOT CA (Civ) 1. The time estimate for the hearing is half a day.



The British Indian Ocean Territory (BIOT) is located about 1500 km from the southern tip of India, 3400 km east of Africa and 3000 km west of Indonesia. The territory comprises the 55 islands of the Chagos Archipelago. It consists of five atolls, including The Great Chagos Bank ??? the largest atoll in the world.

<image>

British Indian Ocean Territory: UK to negotiate sovereignty 2022/23 2 Commons Library Research Briefing, 22 November 2022 . Number 9673 Cover image: NASA Johnson, sts038-086-104 Diego Garcia, November . 1990/image cropped/ CC BY-NC 2.0 Disclaimer

In 2022, British Indian Ocean Territory exported a total of \$5.8M, making it the number 221 exporter in the world. During the last five reported years the exports of British Indian Ocean Territory have changed by -\$11.7M from \$17.5M in 2017 to \$5.8M in 2022.

SCILAR°



British Indian Ocean Territory (BIOT) Overview: The British Indian Ocean Territory (BIOT) is an overseas dependent territory of the United Kingdom that was established in 1965. The BIOT is comprised of six main island groups called the Chagos Archipelago. The largest and most southerly of the islands, Diego Garcia, is now used as a joint

Seychelle bottom le (Desroche Amirante Territory s of 58 islar


The British Indian Ocean Territory prior to the Seychelles's independence in 1976. The land at bottom left is the northern tip of Madagascar. (Desroches is not labelled, but is a part of the Amirante Islands.) Map of the British Indian Ocean Territory since 1976. The territory is an archipelago of 58 islands covering 56 square kilometres (22 sq

Il Territorio Britannico dell''Oceano Indiano [1] [2] [3] (in inglese British Indian Ocean Territory, abbreviato in BIOT) ? un territorio britannico d''oltremare situato nell''oceano Indiano, a met? strada tra l''Africa e l''Indonesia.

SOLAR[°]

? 1/4 ?? 1/4 ? British Indian Ocean Territory,BIOT? 1/4 ?,2300 ,60???. ,67130??? ???

? 1/4 ?? 1/4 ? British Indian Ocean Territory,BIOT? 1/4 ?,2300 ,60???. ,,67130??? ???







The situation in the British Indian Ocean Territory is completely different and not comparable, and I regret that in a way this decision has been made against the backdrop of a Conservative leadership contest, and that colleagues who know a lot better have sought to make partisan points with something so important.

SOLAR°

6. MR CALLUM COWX to be Acting Judge of the British Indian Ocean Territory Supreme Court with effect from 18 December 2023, under Section 7 of the British Indian Ocean Territory (Constitution) Order 2004 and section 9A(1) of the Courts Ordinance 1983, 7, MS MARGARET OBI to be Acting Judge of the British Indian Ocean Territory

? 1/4 ?? 1/4 ? British Indian Ocean Territory, BIOT? 1/4 ?,2300 ,60??? ,,67130???

ENERGY STORAGE SYSTEM



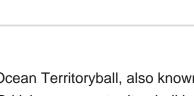


British Indian Ocean Territoryball, also known as BIOTball, is a British overseas territoryball in the Indian Ocean as the rump of British Mauritiusball. It will become British latest lost overseas territoryball by handover to Mauritiusball, except British-American joint military base there.

 Version
(engels ett britti oceane
Battery String-S24
Oceane
Indones
omkringe
[4] och
Garcia,

?versiktskarta. Brittiska territoriet i Indiska oceanen (engelska: British Indian Ocean Territory, BIOT) ?r ett brittiskt utomeuropeiskt territorium i Indiska oceanen, halvv?gs mellan Afrika och Indonesien.Omr?det best?r av sju atoller med totalt omkring 1 000 ?ar. Mauritius g?r anspr?k p? ?arna [4] och har f?tt r?tt i FN. [5]Huvudstad ?r Diego Garcia, d?r USA och Storbritannien

British Indian Ocean Territory er en britisk koloni, der omfatter Chagos?erne i Det Indiske Ocean; 60 km 2 fordelt p? en raekke atoller og skaer spredt ud over et havterritorium p? 54.000 km 2.?erne er udlejet til USA, som har indrettet den sydligste atol, Diego Garcia, til base for US Marine Corps; de er nu ubeboede, bortset fra det militaere personel.




SOLAR°




It is good indeed to discuss the sovereignty of the British Indian Ocean Territory. I understand the hon. Member undertook a visit to the islands back in 2020???maybe even further back???after claims that the UK's exit from the European Union could hinder the sovereignty of the British Indian Overseas Territory. The hon.

SOLAR°



Le territoire britannique de l''oc?an Indien [2] (en anglais : British Indian Ocean Territory, BIOT) est un territoire britannique d"outre-mer situ? dans le centre de l'oc?an Indien.Son ?tendue territoriale a ?volu? dans le temps pour se limiter actuellement ? l"archipel des Chagos.La souverainet? du Royaume-Uni sur cet archipel est contest?e par Maurice et les Maldives [3].

The British Indian Ocean Territory, known as the Chagos Archipelago, is located in the central Indian Ocean, to the south of the Maldives. This territory consists of 55 individual islands spanning a vast marine expanse. Given its geographical location near the equator, the British Indian Ocean Territory is characterized by a tropical climate, with warm and humid ???



The British Indian Ocean Territory (BIOT) comprises some 2300 tropical islands of the Chagos Archipelago in the Indian Ocean, about one-half the way from Africa to Indonesia, around 6?S, 71?30"E is an Overseas Territory of the United Kingdom (UK). Diego Garcia, the largest and southernmost island, occupies a strategic location in the central Indian Ocean and ???

However, since its creation, the British Indian Ocean Territory and the joint UK-US military base on Diego Garcia has had a contested existence. It has been challenged through various international courts and tribunals, threatening the long-term, secure operation of the base. In recent years, this threat had risen significantly.

For our final Global Reef Expedition Mission, we traveled to the Chagos Archipelago, also known as the British Indian Ocean Territory (BIOT), a small island chain in the middle of the Indian ???

