Where is Freyr acquiring Trina Solar?

Under the terms of the agreement, FREYR will acquire Trina Solar's 5 GW solar module manufacturing facility in Wilmer, Texas, which started production on November 1,2024. The facility is expected to ramp up to full production in 2025 with 30% of estimated production volumes backed by firm offtake contracts with U.S. customers.

How much does energy cost in Bonaire?

This profile provides a snapshot of the energy landscape of Bonaire, a special municipality of the Kingdom of the Netherlands located of the coast of Venezuela. Bonaire's utility rates are approximately \$0.35 per kilowatt-hour(kWh), above the Caribbean regional average of \$0.33/kWh.

Does Bonaire have a regulated electricity sector?

In recent years, the Ministry of Eco-nomic Affairs in the Netherlands has been active in reforming the regulation of the electricity sector in Bonaire, both in terms of utility regulation and expanding generator access.13

Who owns Trina Solar?

NEW YORK &OSLO,Norway &NEWNAN,Ga.-- (BUSINESS WIRE)-- FREYR Battery(NYSE: FREY) ("FREYR" or the "Company") has announced that the Company has entered into an agreement to acquire the U.S. solar manufacturing assets of Trina Solar Co Ltd. (SHA: 688599) ("Trina Solar").

Does Bonaire have a utility company?

The utility company for Bonaire is Water-En Energiebedrijf Bonaire N.V.(WEB), which supplies both water and electric-ity to the island. WEB is a government-owned entity and is strictly a distribution utility, owning no generation of its own.

Who regulates Bonaire?

As a special municipality of the Kingdom of the Netherlands, Bonaire is largely regulated by ministries of the Netherlands' national government.

The month of June in Bonaire, Saint Eustatius and Saba experiences gradually decreasing cloud cover, with the percentage of time that the sky is overcast or mostly cloudy decreasing from 74% to 69%.. The clearest day of the month is June 29, with clear, mostly clear, or partly cloudy conditions 32% of the time.. For reference, on October 2, the cloudiest day of the year, the ???



Kralendijk ??? Op de eerste dag van de Eilandentop, gehouden op 16 januari 2024, hebben Bonaire, Sint-Eustatius en Saba hun optimisme uitgesproken over een diepgaande samenwerking. Deze bijeenkomst, gericht op het bereiken van een gezamenlijke samenwerking en standpuntbepaling met betrekking tot de herziening van de WoIBES en FinBES, zag de



Over the course of March in Bonaire, Saint Eustatius and Saba, the length of the day is gradually increasing om the start to the end of the month, the length of the day increases by 20 minutes, implying an average daily increase of 41 seconds, and weekly increase of 4 minutes, 45 seconds.. The shortest day of the month is March 1, with 11 hours, 54 minutes of daylight and the ???



SOLAR[°]


Web: https://www.gebroedersducaat.nl

??????? Bonaire, Sint Eustatius and Saba (Caribisch Nederland) Bonaire, Sint Eustatius and Saba is a country located in Caribbean on the continent of Americas. The population of Bonaire, Sint Eustatius and Saba consists of 30,676 people, whereof 15,790 are male and 14,886 female.

The month of January in Bonaire, Saint Eustatius and Saba experiences essentially constant cloud cover, with the percentage of time that the sky is overcast or mostly cloudy remaining about 51% throughout the month. The lowest chance of overcast or mostly cloudy conditions is 50% on January 14.. The clearest day of the month is January 14, with clear, mostly clear, or partly ???

KRALENDIJK ??? Vanaf 1 april worden op Bonaire, Saba en Sint-Eustatius nieuwe milieuregels van kracht die als doel hebben de kwetsbare natuur en koraal-ecosystemen beter te beschermen. Deze regels zijn ???







Maximise annual solar PV output in Kralendijk, Bonaire, Sint Eustatius, and Saba, by tilting solar panels 11degrees South. Kralendijk, Bonaire, located in the Caribbean Netherlands, presents ???

SC)LAR°

Bonaire???Saint EustasiusSaba,????2010,,Bonaire???Sint EustatiusSaba,???

Crime: Bonaire, Saba, and Sint Eustatius are all assessed as low-crime areas as their small populations provide a high level of social control and their police forces are professional and responsive. Thoe crimes that do occur are generally

non-violent, financially-motivated, and opportunistic

in nature such as pickpocketing, thefts of unattended bags, and ???

4/8








AutoCity Bonaire, Kralendijk. 1,910 likes ? 171 talking about this ? 4 were here. Authorized dealer for Chevrolet, Suzuki, Isuzu, Mitsubishi, MOKE & Honda on Bonaire, Dutch Caribbean AutoCity Bonaire | Kralendijk Bonaire, Sint Eustatius and Saba | Facebook

SOLAR°

Het bevorderen van dialoog over formele samenwerking en het vaststellen van gezamenlijke standpunten over gebieden van gemeenschappelijk belang zijn de belangrijkste uitkomsten van de BES-top die vorige week plaatsvond in Sint-Maarten. Aanwezig op de top waren de leden

van de Eilandsraad en het Bestuurscollege van Bonaire, St. Eustatius en Saba.

A Brief History of Saba and Sint Eustatius (See ABC Islands for Bonaire) Saba is thought to have been inhabited by the Ciboney people as early as the 1100s BC and then, later, circa 800 AD, Arawak peoples from South America, whilst Statia was first inhabited by Caribs.



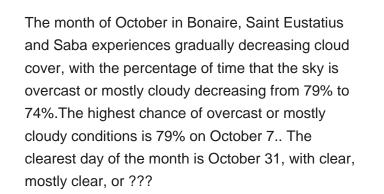




Rotech Bonaire, Kralendijk. 604 likes ? 42 talking about this ? 92 were here. Headquartered in Aruba and serving island communities throughout the Caribbean, Rotech Technical Services provides an

SOLAR°

Energia Tv Bonaire, Kralendijk. 8,390 likes ? 359 talking about this. | BON 2/73 @telbobonaire | CUR 109 @flowcuracao, 102 @digicel | AUA 55 @setarnv | SXM 222 @wtn.tv Energia Tv Bonaire | Kralendijk Bonaire, Sint Eustatius and Saba





Bonaire, Sint-Eustatius, and Saba are in the selected group of 30 islands chosen by the European Union (EU) to participate in the "30 for 2030" project. The islands, which were selected after an extensive selection process, can count on intensive support from the EU to realize their ambition to have fully sustainable energy facilities by 2030.

SOLAR°

The month of May in Bonaire, Saint Eustatius and Saba experiences essentially constant cloud cover, with the percentage of time that the sky is overcast or mostly cloudy remaining about 76% throughout the month. The highest chance of overcast or mostly cloudy conditions is 78% on May 14.. The clearest day of the month is May 31, with clear, mostly clear, or partly cloudy ???

Saba Tourist Bureau, Windward Side, Saba. 7,273 likes ? 328 talking about this ? 10 were here. Saba Tourist Bureau in Windwardside on the Beautiful Caribbean Island of Saba. Saba Tourist Bureau | Windward Side Bonaire, Sint Eustatius and Saba







The month of December in Bonaire, Saint Eustatius and Saba experiences rapidly decreasing cloud cover, with the percentage of time that the sky is overcast or mostly cloudy decreasing from 68% to 54%.. The clearest day of the month is December 31, with clear, mostly clear, or partly cloudy conditions 46% of the time.. For reference, on October 2, the cloudiest day of the year, ???

SOLAR°

DISTRIBUTED PV GENERATION + ES

ORANJESTAD/THE BOTTOM - Er is eindelijk overeenstemming tussen de Openbare Lichamen Sint-Eustatius en Saba enerzijds en de operator van de Makana Ferry, het op Anguilla gevestigde Blue & Blue. TUI biedt vliegtickets van en naar Bonaire aan met 10 procent korting. Advertorial Black Friday bij TUI: 150 euro korting op vakantie naar Bonaire.

The month of February in Bonaire, Saint Eustatius and Saba experiences gradually increasing cloud cover, with the percentage of time that the sky is overcast or mostly cloudy increasing from 51% to 56%.. The clearest day of the month is February 4, with clear, mostly clear, or partly cloudy conditions 49% of the time.. For reference, on October 2, the cloudiest day of the year, ???



8/8





