Where is South Georgia & the South Sandwich Islands located?

Website: Neighbouring countries: None South Georgia and the South Sandwich Islands (SGSSI) is a British Overseas Territory in the southern Atlantic Ocean. This is a collection of islands, consisting of South Georgia and a chain of smaller islands known as the South Sandwich Islands.

Should the South Georgia & South Sandwich Islands have a no-take marine area?

Scientists and governments are calling for large no-take marine areas,free from industrial exploitation. The South Georgia and South Sandwich Islands Marine Protected Area is undergoing its second five-yearly review. Recovery of baleen whales coupled with climate change,means managers must be alert to alternative future ecosystem states.

How are the South Sandwich Islands managed?

The South Sandwich Islands, actively volcanic, consist of a 390-km-long chain of 11 main islands. Fisheries in the South Georgia Maritime Zone are managed using an ecosystem approachaiming to conserve the marine environment. Key Words: sub-Antarctic, South Georgia, South Sandwich Islands, conservation, management, fisheries, tourism.

Are South Georgia and the South Sandwich Islands mountainous?

South Georgia and the South Sandwich Islands are a collection of islands in the South Atlantic Ocean. Most of the islands, rising steeply from the sea, are rugged and mountainous. At higher elevations, the islands are permanently covered with ice and snow.

Is South Georgia a small island?


It is a remote and inhospitable collection of islands, consisting of South Georgia and a chain of smaller islands known as the South Sandwich Islands. South Georgia is 165 kilometres (103 mi) long and 35 kilometres (22 mi) wide and is by far the largest island in the territory.

Who owns South Georgia and the South Sandwich Islands?

The United Kingdomclaimed sovereignty over South Georgia in 1775 and the South Sandwich Islands in 1908. The territory of "South Georgia and the South Sandwich Islands" was formed in 1985;



previously, it had been governed as part of the Falkland Islands Dependencies.



? 1/4 ?? 1/4 ?South Georgia and The South Sandwich Islands,? 1/4 ?SGSSI? 1/4 ?,,???56?18???-59?30?????26?-28?30??? ???

South Georgia & the South Sandwich Islands is a British Overseas Territory in the southern Atlantic Ocean. Stunningly beautiful and rugged, this island wildlife sanctuary, once visited, is ???

In 1775, The UK claimed supremacy over South Georgia and in 1908; over the South Sandwich Islands. 1985 marked the formation of the territory of "South Georgia and the South Sandwich Islands." Argentina declared rule ???





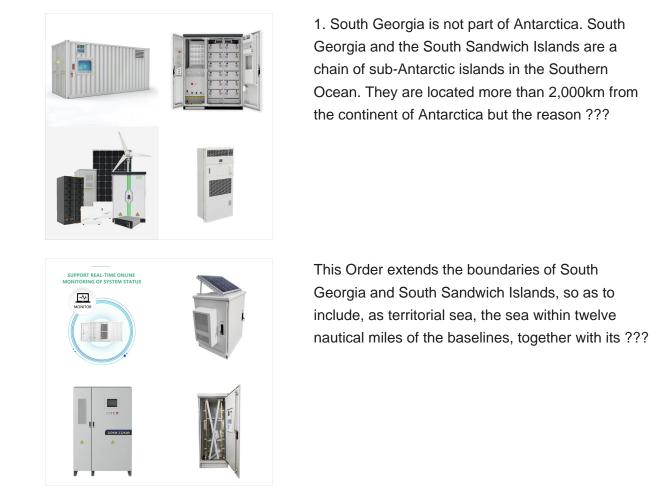
The South Georgia and South Sandwich Islands Marine Protected Area (SGSSI-MPA) is one of the world's largest MPAs, covering an area of 1.24 million km2 (an area 5 x larger than the UK). It was established in 2012 with the aim of ???

The South Atlantic island of South Georgia, situated south of the Antarctic Convergence, was the first Antarctic territory to be discovered. [1] It was first visited in 1675 by Antoine de la Roch?, ???

South Georgia & the South Sandwich Islands is a British Overseas Territory in the southern Atlantic Ocean. Stunningly beautiful and rugged, this island wildlife sanctuary, once visited, is not easily forgotten. Its snow covered peaks, blue ???

11 11

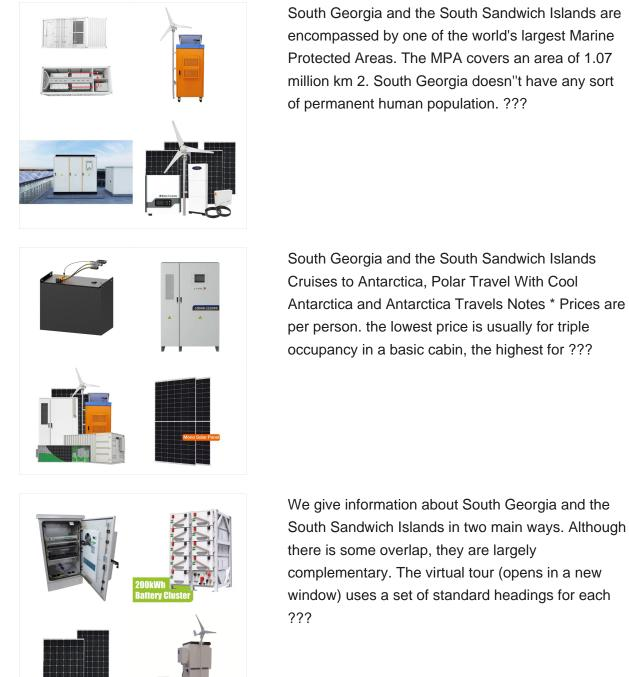






Countries of South America: Argentina ? Bolivia ? Brazil ? Chile ? Colombia ? Ecuador ? Guyana ? Paraguay ? Peru ? Suriname ? Trinidad and Tobago ??? ? Uruguay ? ???





South Georgia and the South Sandwich Islands are encompassed by one of the world's largest Marine Protected Areas. The MPA covers an area of 1.07 million km 2. South Georgia doesn"t have any sort of permanent human population. ???

South Georgia and the South Sandwich Islands Cruises to Antarctica, Polar Travel With Cool Antarctica and Antarctica Travels Notes * Prices are per person. the lowest price is usually for triple occupancy in a basic cabin, the highest for ???