#### Should the Faroe Islands be self-sufficient?

Isolated in the North Atlantic Ocean, the Faroe Islands need to be self sufficientin terms of electricity generation as the Faroese electrical grid is not interconnected to neighbouring countries. SEV operates six hydro power plants, three thermal power plants, three wind farms and one solar power plant.

How many wind farms are there in the Faroe Islands?

Furthermore, external suppliers operate one wind farmand one biomass plant. Total installed capacity in the Faroe Islands is 163 MW and total power generation in 2019 was 386 GWh. Max demand was 63.1 MW in November 2020. In 2018,49% of power generation came from renewable sources, i.e. hydro and wind power, respectively.

Are there renewables in the Faroe Islands?

"In the Faroe Islands, we are blessed with renewables: we have wind, hydro and some sun in the summer; we also have tidal and wave power where we can see great potential," says Nielsen. Since announcing its green vision in 2014, SEV has already done a lot to increase the share of renewables in its energy mix.

Why is Sev the main power supplier in the Faroe Islands?

SEV is the main power supplier in the Faroe Islands. We operate on 17 of the 18 islands that constitute the Faroe Islands. Isolated in the North Atlantic Ocean, the Faroe Islands need to be self sufficient in terms of electricity generation as the Faroese electrical grid is not interconnected to neighbouring countries.

Where are the Faroe Islands located?

Far from continental Europe and surrounded by a vast sea, the Faroe Islands lie in the middle of the North Atlantic between Iceland and Norway.

Will the Faroe Islands use more green energy in 2025?

Even more conservative scenarios predict that the Faroe Islands' current electricity consumption of approximately 350,000 MWh per year will increase to approximately 450,000 MWh in 2025. "The current discussion recommends using more green energyand especially the potential for wind energy is quite high," says one of the islanders.





0 -

Sumba is the southernmost village of the Faroe Islands, located on the island of Su?uroy. Sumba has about 281 residents. Mapcarta, the open map. Sumba solar power plant Power station; Sk?lin Peak; Kn?kin Peak; Popular Destinations in Faroe Islands. Discover T?rshavn, Streymoy, Northern Islands and Klaksv?k.

No matter which of the 18 islands you visit, there is always a remarkable sight ??? even the islands" only jail, located in Mj?rkadalur (Fog Valley), looks down the length of a fjord! Here are some recommended places for sightseeing in the Faroe Islands. Trying to capture the scale of the landscape and do it justice was very challenging.




Before traveling to the Faroe Islands, it is important to check the entry requirements and travel restrictions, especially if you are coming from outside of Europe. As a part of Denmark, the Faroe Islands follow similar regulations, and it is advisable to have a valid passport and any necessary visas for your visit. Overview of G?sadalur





G?sadalur (Danish: G?sedal) is a village located on the west side of V?gar, Faroe Islands, and enjoys a panoramic view over to the island of Mykines.. The G?sadalstunnilin single-lane tunnel, Oct 2005. G?sadalur is located on the edge of Mykinesfj?r?ur, surrounded by the highest mountains on V?gar. ?rnafjall towers to a height of 722 metres to the north, and Eysturtindur ???

The village is known for its incredible hiking trails, which lead you through some of the most scenic landscapes in the Faroe Islands. The tranquility and natural beauty of Ei?i make it a perfect destination for outdoor enthusiasts and those seeking a serene retreat.



Strewn across the North Atlantic, the wild, wet and windy Faroe Islands are a different world. These 18 rugged isles are a realm of austere beauty, where crystal-clear mountain streams cascade down verdant hillsides dotted with turf-roofed homes, their timber walls painted a m?I?e of reds, yellows and blues; a world where sea cliffs, teeming with birdlife, plummet ???



Strewn across the North Atlantic, the wild, wet and windy Faroe Islands are a different world. These 18 rugged isles are a realm of austere beauty, where crystal-clear mountain streams cascade down verdant hillsides ???



G?sadalur is located on the west-side of V?gar, Faroe Islands, and enjoys a panoramic view over the island of Mykines. The tiny village (of 17 in 2007) is surrounded by the highest mountains on V?gar and lies at 62?6"44"N ???



The Faroe Islands lie almost halfway between Scotland and Iceland. Long and narrow Kalsoy stretches north-south with varying landscapes, from steep and jagged to flat and green. The northern tip of





The winter in Faroe Islands experiences essentially constant cloud cover, with the percentage of time that the sky is overcast or mostly cloudy remaining about 71% throughout the season. The highest chance of overcast or mostly cloudy conditions is 73% on January 28.. The clearest day of the winter is December 1, with clear, mostly clear, or partly cloudy conditions 31% of the time.



Many ships have wrecked in the treacherous waters around the Faroe Islands. The stories -- almost every village has at least one -- are tragic and harrowing, though there are also wonderful accounts of Faroese bravery and hospitality. Remains of the ships, their cargo, and their crew, are scattered throughout the islands -- in folk???

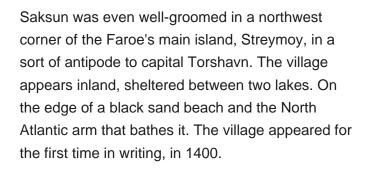


91 likes, 11 comments - yousefaalmulhim on November 18, 2024: "Tj?rnuv?k Village Faroe Islands #tj?rnuv?k #faroeislands #visitfaroeislands #travel #nature #streymoy #faroe #beach #hiking #f?royar #landscape #risinogkellingin #explore #roamthefaroeislands #adventure #ocean #atlanticairways #sea #scandinavia #roadtrip #faer?erne #wanderlust #tjornuvik ???





Ei?i is a village located on the north-west tip of Eysturoy, Faroe Islands. Its name means isthmus in the Faroese language. The town has a population of 669 inhabitants. In the center of the village there is a large stone church from 1881. It was built in connection with the village's centennial. [link, map] 12. Dalur





This study focuses on the power system of Su?uroy, Faroe Islands, which is in the transition towards 100% renewables. The impact of three events on the frequency and voltage responses has been simulated based on ???





In December, the Faroe Islands experience wind, rain, and a fleeting sense of sunshine. Temperatures hover between 3?C and 7?C, but with wind chill, for some crystal-clear skies. In December, the Faroe Islands sees the shortest period of light with sunrise at around 9.30 AM and sunset at 3 PM - daylight lasting only about five hours.

The Faroes have an extensive network of roads and sub-sea tunnels, efficiently connecting major parts across the islands. While the vast majority of the roads are high-quality, some have sharp curves, correlating to the hilly topography, one of which is the iconic road to the village of Nor?radalur in the island of Streymoy, renowned for its winding shape and wondrous ???



The Villingardalsfjall hike starts in Vidareidi village, the northernmost town in the Faroe Islands. The trailhead is located at the end of Gar?svegur road in Vi? Gar?, the northern part of the village. There's no car park directly at the trailhead. The closest parking area (8-9 cars max) is located just down the road from the trailhead.






G?sadalur is one of the most isolated villages in the Faroe Islands of Denmark. This small village is home to a dozen people. Getting there was a difficult task before the single tunnel road was completed in 2004. The only options for visiting G?sadalur village used to be a strenuous hike around the mountain, a boat ride, or a helicopter flight.

Next Total Solar Eclipse. Jun 3, 2133. 108 years. 170 days. All Eclipses and Transits in Faroe Islands. Eclipses Visible from Faroe Islands Visibility Worldwide; Mar 14, 2025 Total Lunar Eclipse Upcoming. Total Lunar Eclipse Mar 29, 2025 Partial Solar Eclipse. Partial Solar Eclipse Sep 7, 2025



The first field solar PV plant in the Faroe Islands has been inaugurated. It is located on an abandoned football field in the village of Sumba, the southern most village on the southern most island of Su?uroy. The 250 ???





Saksun ??? the most beautiful village in the Faroe Islands Erling's old cottage. We saw several people coming down the mountain, who must have started the hike in Tj?rnuv?k, but we didn"t see anyone starting the hike from Saksun like we were about to. Still, when the fog had lifted a bit, we decided to give the hike a go despite the fact



Living conditions in the Faroe Islands are considered attractive for a number of different groups, such as families with small and teenage children and for students, to name a few. Citizens from Nordic countries are free to reside, study and work in the Faroe Islands. All EU citizens, except Nordic nationals, need a residence and work permit to