#### What does Svalbard and Jan Mayen stand for?

Svalbard and Jan Mayen (Norwegian: Svalbard og Jan Mayen,ISO 3166-1 alpha-2: SJ,ISO 3166-1 alpha-3: SJM,ISO 3166-1 numeric: 744) is a statistical designation defined by ISO 3166-1 for a collective grouping of two remote jurisdictions of Norway: Svalbard and Jan Mayen.

What is a Svalbard & Jan Mayen islands?

The United Nations Statistics Division also uses this code,but has named it the Svalbard and Jan Mayen Islands. Svalbard is an archipelago in the Arctic Oceanunder the sovereignty of Norway,but is subject to the special status granted by the Svalbard Treaty.

What do Svalbard and Jan Mayen have in common?

Svalbard and Jan Mayen have in common that they are the only integrated parts of Norway not allocated to counties. While a separate ISO code for Svalbard was proposed by the United Nations, it was the Norwegian authorities who took initiative to include Jan Mayen in the code. Its official language is Norwegian.

What is Svalbard & Jan Mayen in ISO 3166-2?

ISO 3166-2:SJis the entry for Svalbard and Jan Mayen in ISO 3166-2, a system for assigning codes to subnational administrative divisions. However, further subdivision for Svalbard and Jan Mayen occurs under Norway's entry, ISO 3166-2:NO:

#### What's going on in Svalbard?

For such a small, remote community, there is a surprising amount going on in Svalbard, much of it managed by the Community Council. For example, the modern kulturhus (Culture House) opened in 2010 and plays host to a cinema that shows more than 100 movies every year. It also houses a sizeable library, and a popular cafe.

Does Svalbard Posten have a newspaper?

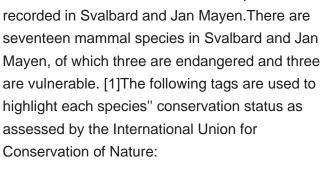
Local newspaper Svalbardpostenis produced weekly, with daily updates posted online. The local newspaper Svalbardposten is produced weekly, with some articles in English. A print version in magazine format is available from the main store and select other outlets, while the online subscription remains popular with

#### former residents.

Polar bear. This is a list of mammal species Conservation of Nature:

> FLORA AND VEGETATION OF SVALBARD AND JAN MAYEN The flora of these islands in the European sector of the Arctic does not differ greatly from the general aspect of the flora of Greenland in the home more plants from northern Svalbard, among them the snow grass, Phippsia algida . In 1818, some species were added by the Scottish explorer

- Rent from people in Svalbard, Svalbard and Jan Mayen from \$20/night. Find unique places to stay with local hosts in 191 countries. Belong anywhere with Airbnb. Modern 2-bedroom apartment in the centre of Longyearbyen with all you need for comforts to feel just like at home. A three minute walk to downtown where you will find



**SOLAR**<sup>°</sup>











? 1/4 ?? 1/4 ?Svalbard og Jan Mayen,ISO 3166-1 ? 1/4 ?SJ,ISO 3166-1 ? 1/4 ?SJM,ISO 3166-1 ? 1/4 ?744? 1/4 ?,???,??:sj??? ???

The flora of these islands in the European sector of the Arctic does not differ greatly from the general aspect of the flora of Greenland in the west, Franz Josef Land and Novaya Zemlya in the east, or Kola and northern??? most Norway in the south. This especially concerns Bear Island and Jan Mayen, both of which are inhabited by a meager flora.



About Assault & Battery Law in Sveagruva, Svalbard and Jan Mayen: Assault & Battery is a serious crime in Sveagruva, Svalbard and Jan Mayen. Assault refers to the act of causing someone to fear imminent harm, while battery involves the actual physical contact that causes harm to another person. These offenses can result in criminal charges and





Svalbard and Jan Mayen (Norwegian: Svalbard og Jan Mayen, ISO 3166-1 alpha-2: SJ, ISO 3166-1 alpha-3: SJM, ISO 3166-1 numeric: 744) is a statistical designation defined by ISO 3166-1 for a collective grouping of two remote jurisdictions of Norway: Svalbard and Jan Mayen. While the two are combined



Por isso, Jan Mayen n?o tem nenhuma liga??o administrativa a Svalbard, estando separada por mais de mil quil?metros de dist?ncia. Embora existam essas diferen?as entre Svalbard e Jan Mayen, a ISO considera ambas um s? ?rg?o de acordo com a 3166-1, sendo uma prefer?ncia do Minist?rio da Noruega incluir Jan Mayen nesse sistema. [6]



Elesco a Battery Motorcycle Manufacturers and suppliers in Svalbard And Jan Mayen, Importer Distributor offer high tech, reliable and fast Battery Motorcycle at the best price Elesco is a known Electric Vehicle Manufacturers, Suppliers in Delhi India.





There were 2,435 internet users in Svalbard and Jan Mayen at the start of 2024, when internet penetration stood at 93.8 percent. Svalbard and Jan Mayen was home to 1,500 social media users in January 2024, equating ???




Country: Svalbard and Jan Mayen; Country Code: +47; International Prefix: 00; National Prefix: None; Overview. This comprehensive guide explores the telephone numbering plan in Svalbard and Jan Mayen, a unique Arctic territory where reliable telecommunications are crucial for safety and connectivity.



Bandera de Noruega, utilizada para representar a Svalbard y Jan Mayen Ubicaci?n de Svalbard. Svalbard y Jan Mayen es una denominaci?n utilizada por la ISO 3166-1 [1] con fines estad?sticos, en el que se agrupan dos territorios de Noruega con jurisdicciones separadas: Svalbard y Jan Mayen.. Tanto Svalbard como Jan Mayen son "parte del Reino de Noruega", aunque no est?n ???





Svalbard and Jan Mayen. 744. SJM. DOPA Explorer is the Joint Research Centre's web based information system on the world's protected areas, which helps the European Commission and other users to assess the state of and the pressure on protected areas at multiple scales. GBIF (2021), GBIF Home Page. Available from https://

Having no permanent residents, Jan Mayen can be visited only by taking part in a boat/ship tour. Svalbard, or Spitsbergen, is an example of Arctic beauty, with its sparkling glaciers, snowcapped peaks and picturesque fjords. Explore the North in its untouched magnificence - pick Svalbard and Jan Mayen as your next travel destination.



Electricity in Svalbard and Jan Mayen - voltage and frequency. All power sockets in Svalbard and Jan Mayen provide a standard voltage of 230V with a standard frequency of 50Hz. You can use all your equipment in Svalbard and Jan Mayen if the outlet voltage in ???





Svalbard and Jan Mayen (Norwegian: Svalbard og Jan Mayen, ISO 3166-1 alpha-2: SJ, ISO 3166-1 alpha-3: SJM, ISO 3166-1 numeric: 744) is a statistical designation defined by ISO 3166-1 of two parts of Norway under separate jurisdictions???Svalbard and Jan Mayen.While the two are combined for the purposes of the International Organization for Standardization (ISO) ???

Im norwegischen Sprachgebrauch heisst die Inselgruppe Svalbard (???k?hle K?ste"). Jan Mayen ist eine 373 km? grosse Insel ca. 650 km nord?stlich von Island in der Gr?nlandsee und ist politisch gesehen ein integraler Teil Norwegens, geh?rt jedoch zu keiner der norwegischen Provinzen. Die Inselgruppe Spitzbergen liegt n?rdlich des



See towering mountains, stunning fjords, majestic waterfalls and gigantic glaciers as you explore Svalbard, Jan Mayen, Greenland and Iceland. Spend several days soaking up the natural beauty of Northwest Spitsbergen National Park and the Scoresby Sund, the largest fjord system on Earth. Discover volcanic Jan Mayen, as well as the remote Icelandic village of Grundarfj?r?ur and ???





The Ideal 14-Day Svalbard and Jan Mayen Itinerary. This 14-day itinerary is designed to help you experience the best of both Svalbard and Jan Mayen, offering a perfect blend of adventure, exploration, and cultural immersion.

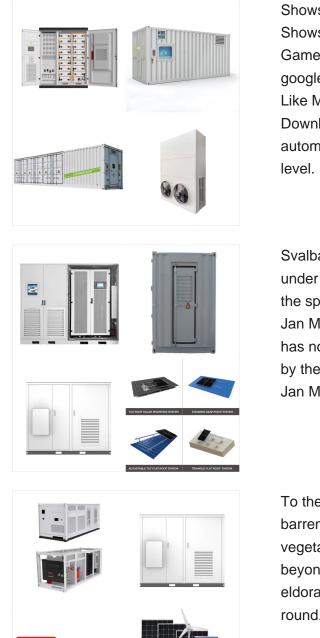


Saft has won a turnkey contract for a 7MWh battery energy storage system (BESS) in a Norwegian archipelago which it claims is the largest in the Arctic, although much larger projects near the polar circle have ???



Svalbard i Jan Mayen (norw. Svalbard og Jan Mayen, ISO 3166-1 alfa-2: SJ, ISO 3166-1 alfa-3: SJM, ISO 3166-1 numeryczny: 744) jest nazw?? statystycznej jednostki zdefiniowan?? w ISO 3166-1.Sk??ada si?? z dw?ch norweskich terytori?w z niezale? 1/4 n?? jurysdykcj??: Svalbard i Jan Mayen.Terytoria te s?? po????czone dla cel?w kategoryzacji Mi??dzynarodowej Organizacji ???





Shows fluttering 3D flag on your home screen. Shows fluttering 3D flag on your home screen. Games. Apps. Movies & TV. Books. Kids. google\_logo Play Svalbard and Jan Mayen Free. I Like My Country - Flag. Contains ads. 100+ Downloads. Everyone. info. - Wind speed changes automatically according to your device's battery level. Flag will

Svalbard is an archipelago in the Arctic Ocean under the sovereignty of Norway, but is subject to the special status granted by the Svalbard Treaty. Jan Mayen is a remote island in the Arctic Ocean; it has no permanent population and is administrated by the County Governor of Nordland. Svalbard and Jan Mayen have in common that they are the

To the uninitiated, Svalbard may seem desolate and barren with large open landscapes, sparse vegetation and endless glaciers. But if you look beyond this first impression, you will discover an eldorado of nature-based experiences ??? all year round.





Svalbard et Jan Mayen est un groupe d"?les au nord de la mer de Barents, sur l"oc?an Arctique. Le pays a une superficie totale de 62.045 km? et une longueur totale de c?tes de 124 km. Cette masse terrestre correspond ? environ 11% de la taille de la France. Svalbard et Jan Mayen est ainsi le 25e plus grand pays d"Europa et le 126e au



? 1/4 ?? 1/4 ? Svalbard og Jan Mayen, ISO 3166-1 ? 1/4 ?SJ,ISO 3166-1 ? 1/4 ?SJM,ISO 3166-1 ? 1/4 ?744? 1/4 ?,??? ,???



there is more than one town in svalbard, in fact there are 8 towns, 3 more if we include jan mayen as part of svalbard and jan mayen Barentsburg,Grumant,Hiorthhamn,Longyearbyen,Ny -?lesund,Pyramiden,Sveagruva,Nybyen,Flyplassen Terminal/Toll,Olonkinbyen, and Puppebu. Reply

